The order under the Road Traffic Regulation Act 1984


### Schedule 1

### A38 Worcester Road, Worcester -40 MPH Speed Limit

A38 New Ketch Roundabout: over its entire length.


**A38 from its junction with A38 New Ketch Roundabout:** to a point 195 metre south of its junction with Taylors Lane.

# Signed scanned copy of the sealed order



#### Schedule 1

# A38 Worcester Road, Worcester -40 MPH Speed Limit



### Map and plan of the area


Map of A38 Worcester Road, Worcester and the updated speed limit implemented by the above order.

## **Description of the map**

The map shows the updated speed limit on A38 Worcester Road, **Worcester update** the speed limit to 0 miles per hour:

A38 New Ketch Roundabout: over its entire length.

A38 from its junction with A38 New Ketch Roundabout: to a point 195 metres south of its junction with Taylors Lane.





#### R TO TRAFFIC PEGULATION ACT 1984

## THE COUNTY OF BEREFORD AND WORCES

#### (A38, WORCESTER TO TEWKESBURY ROAD, WORCESTER)

\*\*That length of the Lorent and Worcester to Tewkesbury road in the City of Worcester in the Country of Hereford and Worcester to Tewkesbury road in the City of Worcester in the Country of Hereford and Worcester to Tewkesbury road in the City of Worcester in the Country of Hereford and Worcester to Tewkesbury road in the City of Worcester in the Country of Hereford and Worcester to Tewkesbury road in the City of Worcester in the Country of Hereford and Worcester to Tewkesbury road in the City of Worcester in the Country of Hereford and Worcester which extends from the Country of Hereford and Worcester which extends from the Country of Its metres south westerly direction shall case to be a restricted road with the Country of Hereford and Worcester which extends from the Country of H

