# Statement of Reasons for proposing to make an Order under the Road Traffic Regulation Act 1984

Lengths of road in the Parish of Hartlebury, in the District of Wychavon, and lengths of road in the Parish of Stourport, in the District of Wyre Forest in the County of Worcestershire subject to the provisions of Article 1 of this Order.

#### **SCHEDULE 1 30mph Speed Limit**

A4025 Worcester Road From a point 16 metres northwest of its junction with

Power Station Road for a distance of 380 metres in a

south easterly direction

#### SCHEDULE 2 40mph Speed Limit

A4025 Worcester Road/Stourport

Road

From its junction with A449 Mitre Oak roundabout to a point 364 metres southeast of its junction with Power

Station Road.


B4193 From a point 220 metres northeast of its junction with


C2172 Wilden Lane in a north easterly direction then south easterly direction to a point 100 metres southeast

of its junction with UC11318 Wilden Top Road.

Church Lane For its entire length.

# Signed scanned copy of the sealed order





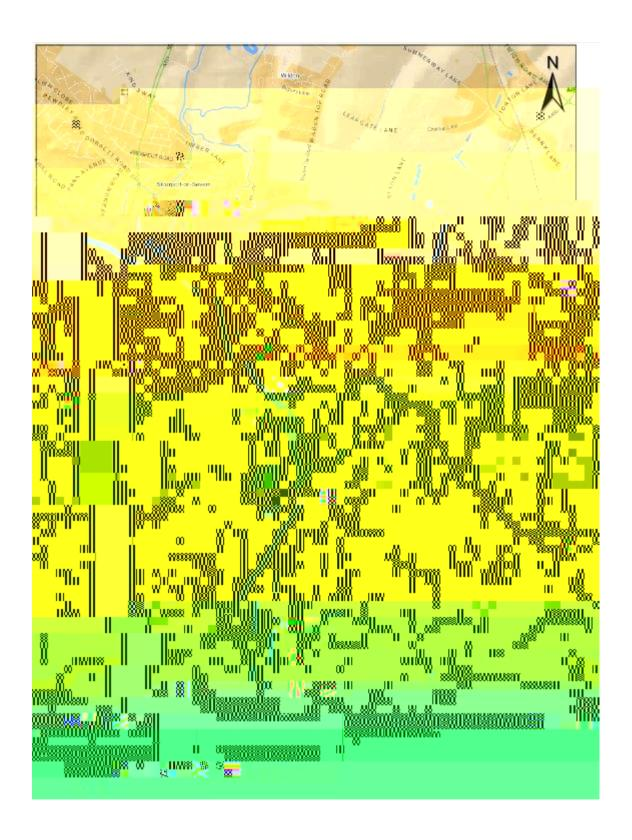
## Map and plan of the area


Map of A4025 Worcester Road, Hartlebury, A4025 Worcester Road/Stourport Road, Crossway Green/Titton and B4193 Stourport and the update to 40 mph speed limit zones implemented by the above order.

### **Description of the map**

The map shows the **update** to 40 mph speed limit zone on A4025 Worcester Road, **Hartlebury:** 

**A4025 Worcester Road:** From a point 364m southeast of its junction with Power Station Road to a point 10 metres northwest of its junction with UC11308 Sandy Lane.





# SCHEDULE Lengths of road in the Parish of Hartlebury, in the District of Wychavon, and lengths of road in the Parish of Stourport, in the District of Wyre subject to the provision Article 1 of this Order. 30mph Speed Limit: From a point 16 metres northwest